

Global Navigation Satellite Systems Engineering, Policy, and Design

**GLONASS** 



Home Applications -


Columnists - Insider -

Subscribe - Become an Advertiser

# **ESA, NASA Race to the Moon for First Lunar GNSS Fix**

March 26, 2021

By Inside GNSS

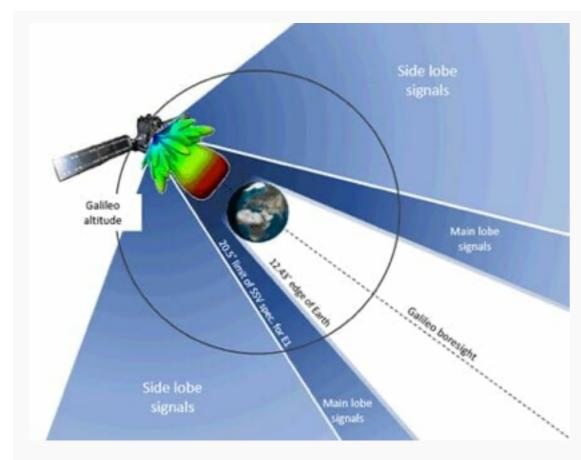


An experimental European Space Agency (ESA) moon-bound payload will carry an advanced GNSS receiver to perform what may be the first satnav positioning fix in lunar orbit. ESA's Lunar Pathfinder mission, a public-private partnership due to launch by the end of 2023, will take an early step in an ESA plan to expand reliable satnav coverage and communication links to explorers around, and ultimately upon the surface of, the moon during this decade.

An overview of previous, current and future PNT projects concerning the moon was given in two recent *Inside GNSS* Working Papers columns, <u>Across the Lunar Landscape – Exploration with GNSS</u> <u>Technology</u> (Sept/Oct 2020) and <u>Across the Lunar Landscape: Towards a Dedicated Lunar PNT System</u> (Nov/Dec 2020). More recently, a news story chronicled a joint initiative by NASA and the Italian Space Agency: <u>Lunar GNSS Receiver Experiment (LUGRE) to Deliver First GNSS Fix from the Moon in 2023</u>. NASA selected <u>Spirent Federal Systems to test the GNSS receivers</u> intended for deployment in the upcoming lunar exploration. Finally, the Institute of Navigation recognized <u>a team of NASA engineers with</u> <u>the Samuel M. Burka</u> award, for a conference paper on NASA's GPS Antenna Characterization Experiment (GPS ACE).

Clearly, a second race to the moon is on.

## **Side Lobe Signals Currently Obtainable**



GNSS constellations already deliver usable signals as far away as the moon, even though they were not purposed to do so. Most of the energy of their navigation



**RNSS/SBAS** 

Search



LEARN MORE



UNPRECEDENTED PERFORMANCE AT YOUR FINGERTIPS



Tactical-Grade IMU
Heading: 0.05°-0.1°
Pitch/Roll: 0.015°
GNSS: L1/L2/E1/E5 with RTK/PPK
Learn More



High Performance of for GNSS-Inertial Positioning Solutions from Applanix LEARN MORE appland

Galileo side lobe signals. All images courtesy ESA.


antennas radiates directly towards Earth, which blocks its use further away in space. However, explains Javier Ventura-Traveset, ESA GNSS Senior Advisor, "navigation signal patterns also radiate sideways, like light from a flashlight, and past testing shows these antenna side lobes can be employed for positioning, provided adequate receivers are implemented."

In 2019, NASA's Magnetospheric Multiscale

Mission acquired GPS signals to perform a fix and determine its orbit from 187,166 km away, nearly halfway to the moon. "The receiver we will embark on Lunar Pathfinder will have a significantly improved sensitivity, employ both Galileo and GPS signals and will also feature a high-gain satnav antenna," adds Ventura-Traveset. The high sensitivity receiver's main antenna was developed through ESA's General Support Technology Programme, with the receiver's main unit developed through ESA's Navigation Innovation and Support Programme (NAVISP).

The receiver project is led by navigation engineer Pietro Giordano: "The high sensitivity receiver will be able to detect very faint signals, millions of times weaker than the ones received on Earth. The use of advanced on-board orbital filters will allow to achieve unprecedented orbit determination accuracy on an autonomous basis." The Lunar Pathfinder receiver is projected to achieve positioning accuracy of around 100 m.

### The Challenge of Lunar Orbits



Lunar Pathfinder will relay signals from other Moon missions. Courtesy ESA.

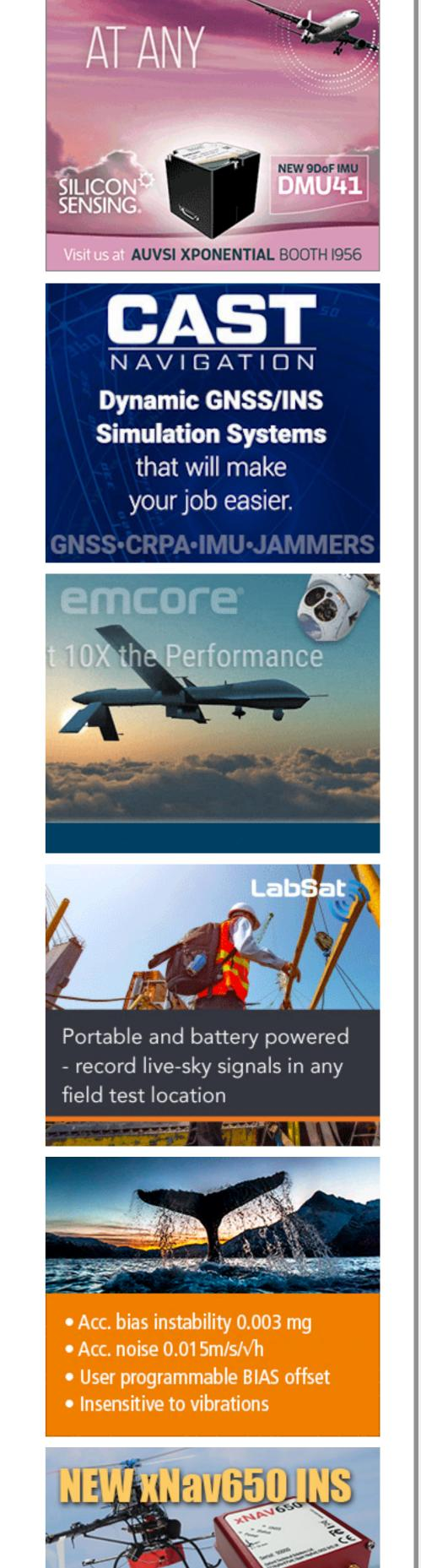
Satnav will enable orbit determination for lunar satellites, notes Werner Enderle, Head of ESA's Navigation Support Office. "Traditional orbit determination for lunar orbiting satellites is performed by radio ranging, using deep-space ground stations. This Lunar Pathfinder demonstration will change the entire approach. It will not only increase spacecraft autonomy and sharpen the accuracy of results, it will also help to reduce operational costs."

While lunar orbits are often unstable, with low-orbiting satellites drawn off course by the lumpy mass concentrations, or mascons, making up the moon, Lunar Pathfinder will follow a highly-stable frozen elliptical orbit, focused on the lunar South Pole, a prime target of future expeditions.

The Earth-orbiting GNSS constellations should remain in view of Lunar Pathfinder for the majority of testing. The main challenge will be overcoming the limited geometry of satnav signals all coming from the same part of the sky as viewed from the moon, along with their low signal power.

#### **Lunar Communication and Navigation Service**

Lunar Pathfinder's demonstration that terrestrial satnav signals can be employed to navigate in lunar orbits will be an important early step in ESA's Moonlight initiative. Supported through three ESA Directorates, Moonlight will go on to establish a Lunar Communication and Navigation Service.



"Moonlight will allow to support missions that cannot use Earth satnav signals, such as landers on the far side and is planning to cover the current gap towards the needs expressed by the Global Exploration community, targeting positioning accuracy below 50 metres," explains Bernhard Hufenbach, managing commercialization and innovation initiatives for space exploration at ESA.



Artist's impression, lunar settlement with comsat overhead. This and the image at the top of this page, both courtesy ESA, are from a video viewable at https://www.esa.int/Applications/Navigation/Galileo\_will\_help\_Lunar\_Pathfinder\_navigate\_around\_Moon.

As well as facilitating lunar exploration, these satnav signals might one day become a tool for science in their own right, used, for example, to perform reflectometry across the lunar surface; sounding the scant dusty exosphere that surrounds the Moon or by providing a common time-reference signal across the Moon, to be used for fundamental physics or astronomy experiments.

Story compiled from information provided by ESA.

#### **Related Posts:**











deal for SWaP constrained

and UAV based applications

Navtech6P5

drones, mobile mapping,

LEARN MORE



AHEAD OF WHAT'S POSSIBLE


The PNT T.A.P. (Toughening, Augmenting, Protecting) Dance

Record Deliveries, Continued Success: The U.S. PNT Enterprise

All Features >


Read the Digital Edition







Current\_Issue\_Online Current\_Digital\_Edition Digital\_Edition\_Archive



Home Applications Columnists Advertise Subscribe Copyright © Inside GNSS Media & Research LLC. All rights reserved. | Privacy Policy 157 Broad Street, Suite 307 | Red Bank, New Jersey USA 07701, Telephone (732) 741-1964 Website by: **BCS**