

ESA Activities related to GNSS Space Service Volume

Prof. Dr.-Ing. Werner Enderle

Head of Navigation Support Office European Space Operation Centre (ESOC)

Presentation to the PNT Advisory Board 2016-12-08, Redondo Beach, CA, USA

ESA UNCLASSIFIED - For Official Use

European Space Agency

Overview of Presentation

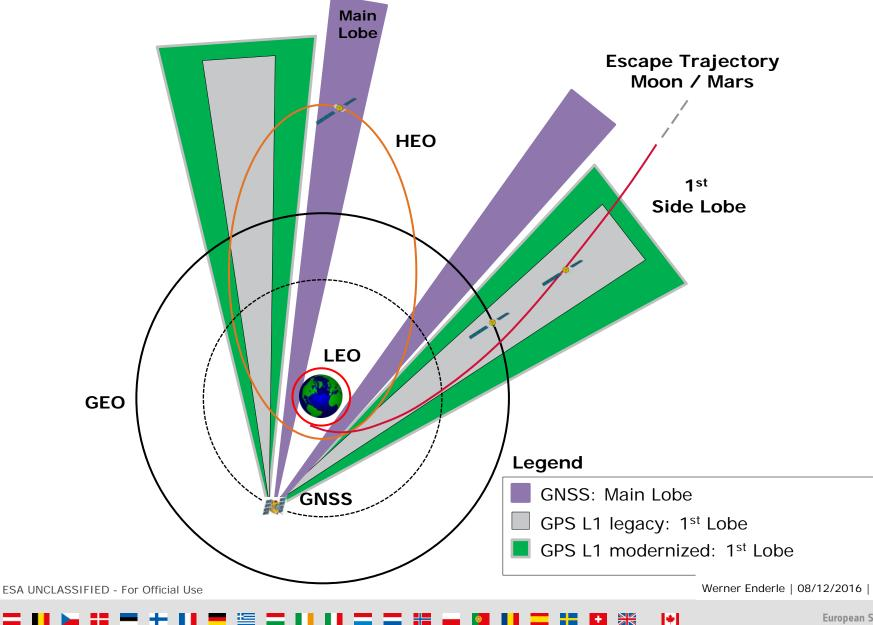
- Introduction
- Technical Aspects related to GNSS SSV
- Interoperable GNSS SSV Benefits to Users
- ESA Activities related to GNSS SSV
- Conclusions





Introduction – General Overview





+

European Space Agency

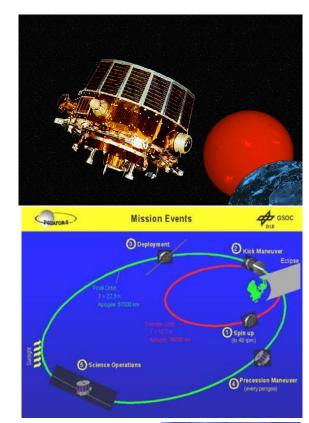
Slide 3

Introduction – History



Use of GNSS signals for GEO altitude and above (Civil)

- 1997 EQUATOR-S, DLR Scientific Mission
- first time that GPS signals were tracked above GEO altitudes
- EQUATOR-S altitude for tracking GPS
- signals > 61000 km
- first time that GPS signals were tracked in 1st Side Lobe
- 1997 TEAMSAT, ESA Mini-Satellite
- 1997 FALCON-GOLD, USAF academy mission
- 2004 AMSAT AO-40, Amateur Radio Satellite with NASA Experiment





Werner Enderle | 08/12/2016 | Slide 4

ESA UNCLASSIFIED - For Official Use

= 88 🛌 ## #88 🗯 🚝 🚝 = 88 88 == 12 ## 🔤 88 == 12 ## ## 101



- 1. GNSS Satellites
 - Antenna design on-board the GNSS satellites
 - Power level of emitting GNSS signal
- 2. Orbit conditions of user satellite
 - Geometry free space loss
 - Dynamic (velocity) Doppler shift of GNSS signals
 - Attitude of user spacecraft
- 3. GNSS equipment on-board the user spacecraft
 - Type of multi-freq. user antenna (batch vs directive)
 - Mounting of GNSS antenna on-board the user spacecraft
 - Capability to acquire and track weak GNSS signals
 - GNSS receiver concept hardware or software receivers

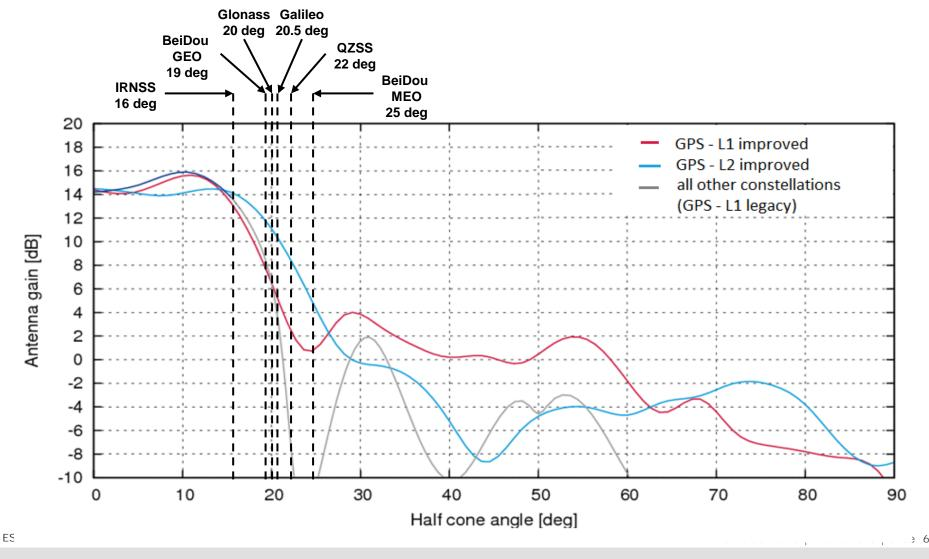
ESA UNCLASSIFIED - For Official Use

Werner Enderle | 08/12/2016 | Slide 5

Technical Aspects related to GNSS SSV



GNSS spacecraft (transmitter) antenna design is one of the key elements for the signal usage by Space Users (Example GPS Block IIR/IIR-M)



Interoperable GNSS SSV – Benefits to Users 1/5



Benefits to User - Technology Aspects

- Enabler for new mission-and service concepts
 - Navigation for low thrust profiles for raise of Orbit altitude (e.g. LEO -> GEO)
 - Relative Navigation for Satellite Formation Flying
 - GEO co-location, more satellites in a box
 - Earth and Space Weather prediction
 - New science missions
- Development of GNSS Receiver core technology, applicable for a variety of missions
- Use of multiple antennas provides the capability for determination of Orbit, precise Time and Attitude, based on only one sensor and all of this information is available on-board
- Impact on avionics architecture, use of same sensor concept for a wide range of mission types from LEO to GEO and beyond

ESA UNCLASSIFIED - For Official Use

Werner Enderle | 08/12/2016 | Slide 7

The set of th



Benefits to User - Performance Aspects

- Visible number of GNSS satellites above LEO altitude allows for nearly continuous on-board generation of Position, Velocity and Time (PVT)
- Improved relative geometry between GNSS and space User results in higher accuracy Orbit Determination for Users
- Availability of multi-frequencies, multi-signals and multi constellations allows the development of new positioning concepts/algorithms tailored towards specific mission needs
- Development of new improved Precise Orbit Determination (POD) concepts with increased accuracy for
 - Absolute and relative POD (e.g. Formation Flying)
 - on-ground and also on-board implementation
 - New algorithms can relay more on observations rather than on dynamic modelling

ESA UNCLASSIFIED - For Official Use

Werner Enderle | 08/12/2016 | Slide 8



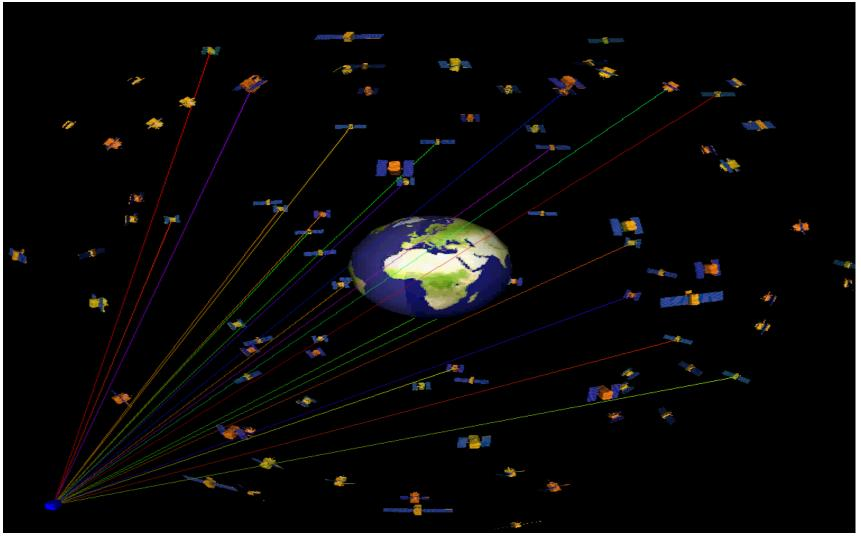
Benefits to User – Operational Aspects

- Development of new operations concepts with reduced Ground interaction
- Increase of on-board autonomy
- Increase of robustness of spacecraft navigation and operations, due to the fact that the GNSS receiver is not depending on only one specific GNSS
- Ground Segment standardised operational concept for spacecraft navigation for multi mission scenario from LEO to HEO
- Increase in spacecraft operations resiliency

Interoperable GNSS SSV – Benefits to Users 4/5



Initial Simulations and Results – GEO Acquisition Threshold 10 dbHz for GNSS Receiver



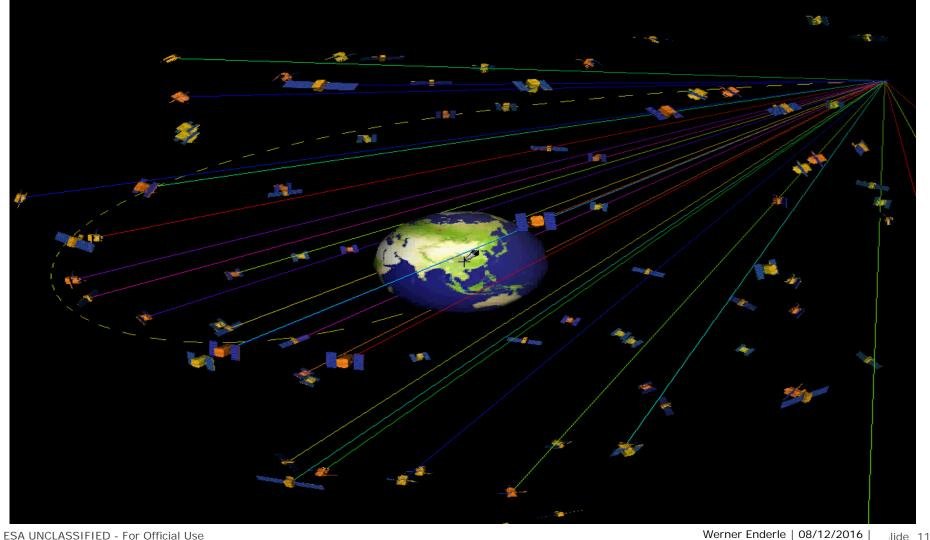
ESA UNCLASSIFIED - For Official Use

Werner Enderle | 08/12/2016 | lide 10

Interoperable GNSS SSV – Benefits to Users 5/5



Initial Simulations and Results – PROBA 3 Acquisition Threshold 10 dbHz for GNSS Receiver



UNCLASSIFIED - For Official Use

|+|

European Space Agency



| ID | Activity | Objectives | Budget in k€ | Duration in Month | Status |
|----|---|---|-----------------|-------------------|---------------------------------------|
| 1 | Various ESA studies related to the use of GNSS for support to Lunar Missions | Identification of GNSS receiver requirements and architectural design | - | - | Started in 2011 |
| 2 | AGGA4 (Advanced Galileo and GPS ASIC) – GAMIR Space receiver development (multi constellation, multi freq.) | Aimed to develop and qualify an EM version of receiver | - | - | Start in 2012 Completed in 2015 |
| 3 | GNSS Space Service Volume Extension – Phase 1 | Impact analysis and identification of technology and operational drivers | 250 | 18 | Start in 2016 |
| 4 | GNSS Space Service Volume Extension – Phase 2 | Detailed Req identification and development of new POD concepts for GNSS SSV and beyond | 600 | 24 | Start in 2017 |
| 5 | On-Board Precise Orbit Determination – New POD Concepts | Development of new on- board POD concepts | 300 | 18 | Start in early 2017 |
| 6 | Next Generation of Space Receiver – AGGA5 | Identification of new Requirements | - | | Start in 2017 |

= II 🛌 == + II = 😇 = II II = = = 活 🖬 🚺 II = = 👬 🖽 🗰



- Activity
 - GNSS Space Service Volume Extension
- Main Objectives
 - 1. Analyzing the impact of the GNSS SSV extension on
 - existing GNSS POD concepts for satellite missions in LEO, MEO, GEO, GTO, and HEO
 - existing GNSS software designs for space users
 - existing operational concepts for space users
 - ground operations

taking full advantage of the extension of the GNSS signal availability for the before mentioned orbit types.



- 2. Identification of drivers for
 - potential new POD concepts for satellite missions in LEO, MEO, GEO, GTO, and HEO
 - potential new operational concepts for space users that will perform OD, POD based on GNSS and/or users that will have GNSS receivers as an integral part of the AOCS,
 - communication demands between the ground and the space segment
 - potential changes of ground segment operations considering the GNSS SSV extension.



- Activity
 - On-Board Precise Orbit Determination New POD Concepts
- Main Objectives
 - Development of new concepts for on-board precise orbit determination (POD) for satellites in LEO, MEO, GEO and HEO orbits using GNSS and similar techniques (e.g. DORIS, Satellite Laser Ranging) complemented by ground to space and inter-satellite links.
 - Identification and development of key drivers and requirements for new on-board POD concepts
 - Detailed analysis of selected new on-board POD concepts

GNSS SSV for Galileo Activities by European Commission



R&D for Galileo Space Service



- Project Scope, various areas:
 - ★ Characterisation of GNSS Space Users and their GNSS Requirements
 - ★ Review current Galileo System characteristics relevant for Space Service, and perform gap analysis wrt identified Space Service requirements
 - ★ Characterise the emissions of orbiting Galileo satellites, usable by space GNSS receivers
 - ★ Contribute to the definition of Mission and User Level Requirements for Galileo 2nd Generation
 - Technical Support to International Coordination on SSV and Awareness
 => relevant for ICG
 - Advanced Signal Processing for GNSS Receivers tailored to space service applications
- ★ Budget: 900 k€ (fully funded)
- Project duration: 18 months

The European GNSS Programmes

ESA UNCLASSIFIED - For Official Use

Conclusions



- Interoperable GNSS Space Service Volume is considered by ESA as an enabler for many new missions, ranging from science to fully commercial applications
- Interoperable GNSS Space Service Volume will drive developments of technology, new navigations concepts and algorithms for space users for LEO, GEO, HEO and far beyond
- Interoperable GNSS Space Service Volume will have a significant impact and potentially change spacecraft design and operations concepts

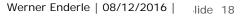
ESA UNCLASSIFIED - For Official Use

Disclaimer

The content of this presentation is not reflecting an official ESA position related to the subject topic.

This presentation reflects only the view of the author of this presentation.





+

+

