

The ESA/ESOC Analysis Centre progress and improvements

Tim Springer, <u>Florian Dilssner</u>, Erik Schönemann, Rene Zandbergen, Werner Enderle

ESOC - Navigation Support Office, Darmstadt, Germany

IGS Workshop 2017, Paris, France

Content



- 1. ESA/ESOC Changes with introduction of ITRF2014
 - a. ITRF2014 and IGS14.atx
 - b. Power Thrust for GPS and GLONASS
 - Updated Infra-Red Properties for GPS IIR and GLONASS satellites
 - d. Tuned GPS IIF box-wing satellite properties
- 2. Sub-daily ERP model investigations
 - a. Long standing issue with 14 day periods in GNSS time-series
 - b. Revisit of work done in 2011, which was revived in 2014
- 3. Preparing for the inclusion of Galileo in ESA/ESOC routine IGS products
 - a. IOV (GAL-1) metadata available!
 - b. FOC (GAL-2) metadata to follow
 - c. Galileo results are very good

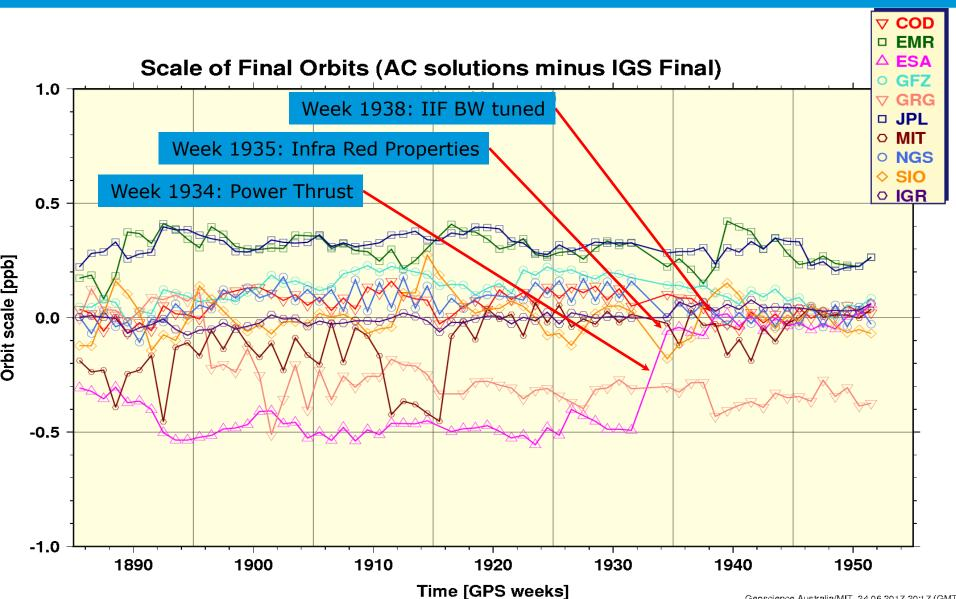
ITRF2014 and Related Changes



- ESA/ESOC IGS Analysis changes
 - ITRF2014 and IGS14.atx
 - Significant changes, also Z-PCO's of GPS and GLONASS
 - Introduced (finally) Power Thrust for GPS and GLONASS
 - Updated Infra-Red (IR) Properties for GPS IIR and GLONASS satellites
- Box-wing for IIF was turned of in 2016 due to giving poor results
 - Need to turn it on for scale induced by Earth radiation
 - Standard IGS values do not work very well!
 - Tuned the values, but still sub-optimal
 - Looking into "reradiation" effect

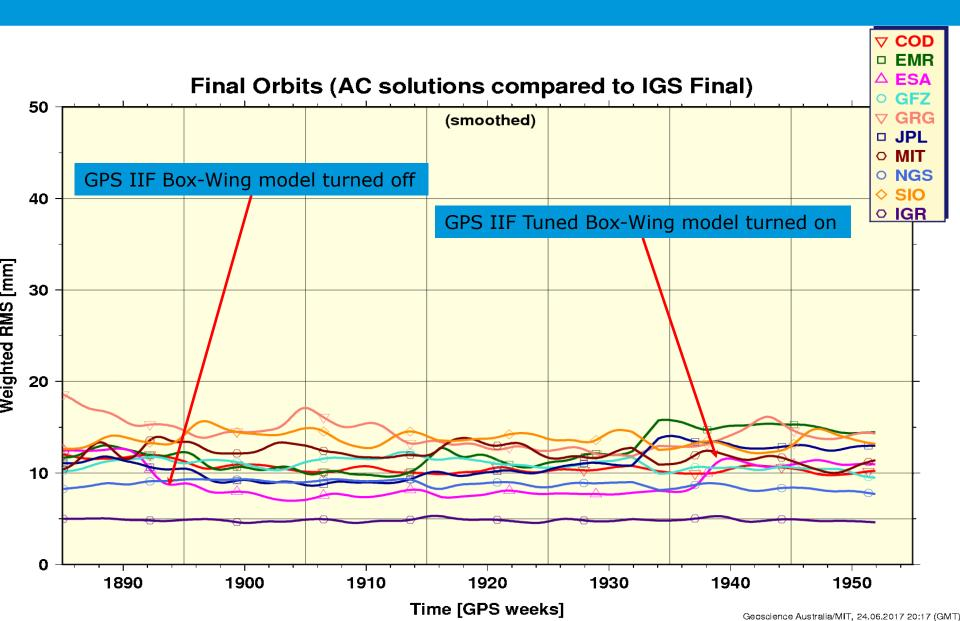
ESOC IGS Changes: Effect on Orbit Scale





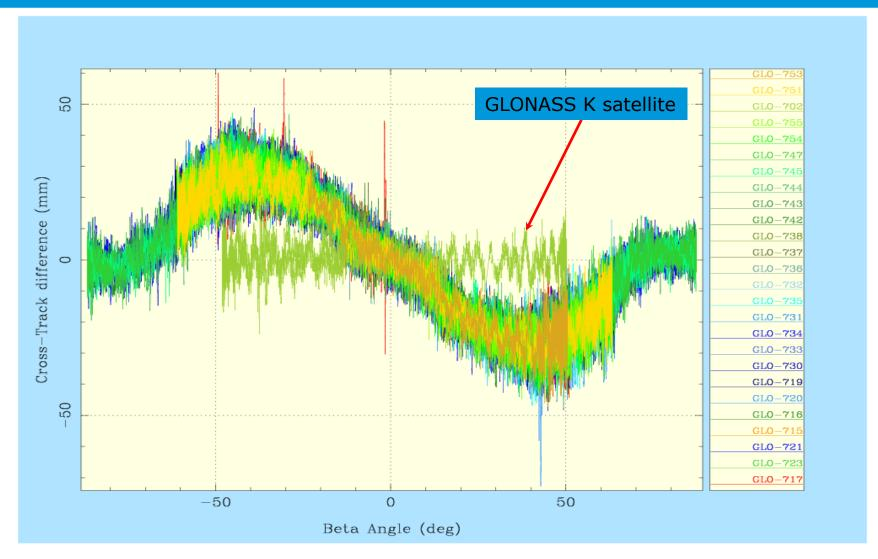
ESOC IGS Changes: Effect on Orbit Comparison





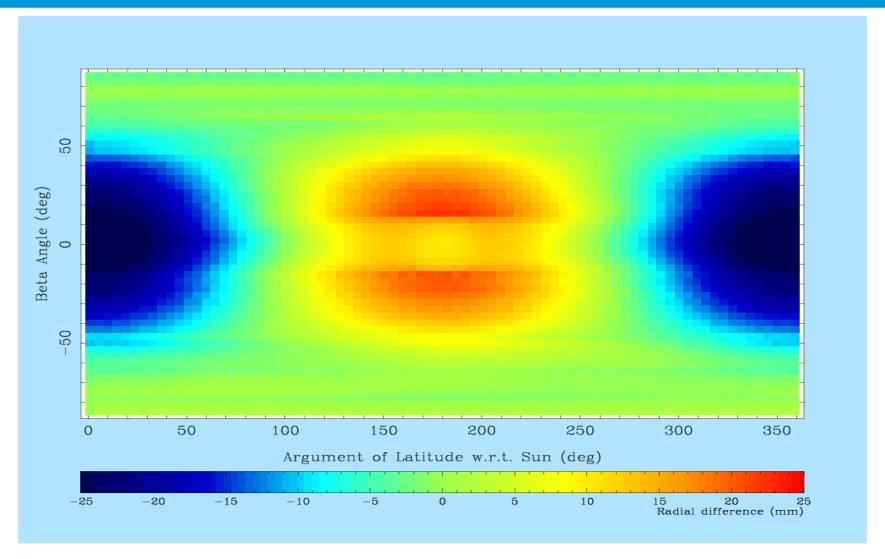
GLONASS Re-radiaton: Cross-Track Effect





GLONASS Re-radiaton: Radial Effect





Re-radiation Effect



- Rather surprising results when using re-radiation
 - Largest differences found for GLONASS!
 - GPS <4mm, GLONASS 20mm for cross-track RMS differences
- Initially reason unclear but then found:
 - For GLONASS IGS Box-wing values for +Z and -Z different
 - GPS values are identical for +Z and -Z
 - Solar Radiation only shines on +X, +Z and -Z
 - Difference between Z-sides causes a significant force!
- Very unlikely that the Z-sides are the same
 - +Z-side has the GNSS antenna pointing towards the Earth
 - -Z-side is certainly very different!

Sub-daily ERP model investigations A bit of history.....



- Sub-daily ERP model investigations initially done in 2011
 - Used different models: IERS, GOT4.7, TPXO7.1, and Gipson (2010a.hfeop_v3_cor6_bakcon)
- Renewed interest after hearing Gipson presentation in 2014 at UAW (after IGS workshop in Pasadena)
 - Despite adding 4 more years of data model is not changing anymore. This is what VLBI gives us
 - Agreed with Gipson to (re)test his model
 - Took until 2016 to re-establish contact, testing in 2017
 - Model: orthow_2016b_withlibra
- Other models also considered
 - Bonn models (Artz) VLBI, and VLBI&GPS model
 - Vienna model planned, but so far no source code obtained

Sub-daily ERP model investigations Test set-up



- Boundary conditions:
 - To see the effect clearly at least 1 year of data needed
 - For station coordinates probably even longer period is needed
 - Testing should be quick in order to keep it interesting and stay motivated, ideally "overnight"
- Selected setup:
 - Use ESA/ESOC IGS Final processing set-up
 - But limit tracking station network to 60 stations
 - Do the preprocessing only once so that all test solutions use exactly the same data
 - Use GPS, GLONASS <u>and Galileo</u> as the near 12 hour periods of GPS may be an issue. The different orbit constellations should also help to separate real model effects from artificial GNSS effects

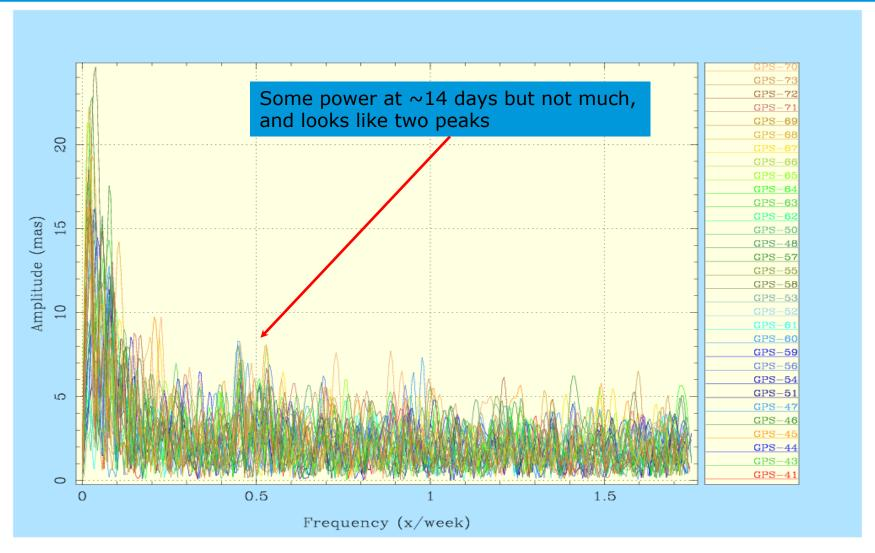
Sub-daily ERP model evaluations



- Look at orbit overlaps:
 - Radial, along-, and cross-track
 - Some signals cross-track but not very clear
 - Look at overlap of the Kepler elements
 - Very clear signal in right ascension of the ascending node (RAAN)
- Look at ERP differences to IERS pole series
 - Some signals in the pole rates and LOD
- Look at repeatability of the station coordinates
 - Seems 60 stations may be too limited
 - And/or one year timeframe to little to separate signal from other station related effects

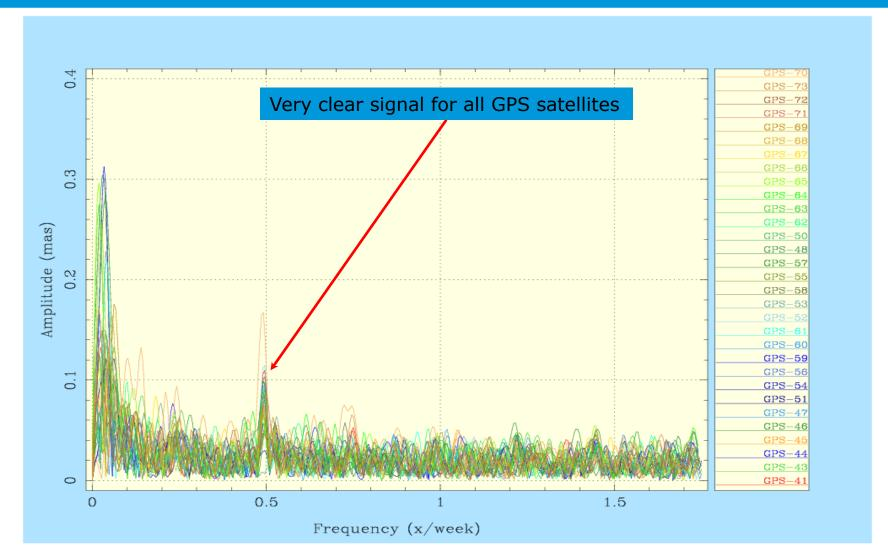
GPS Amplitude Spectrum IERS Model: Cross-track orbit overlaps





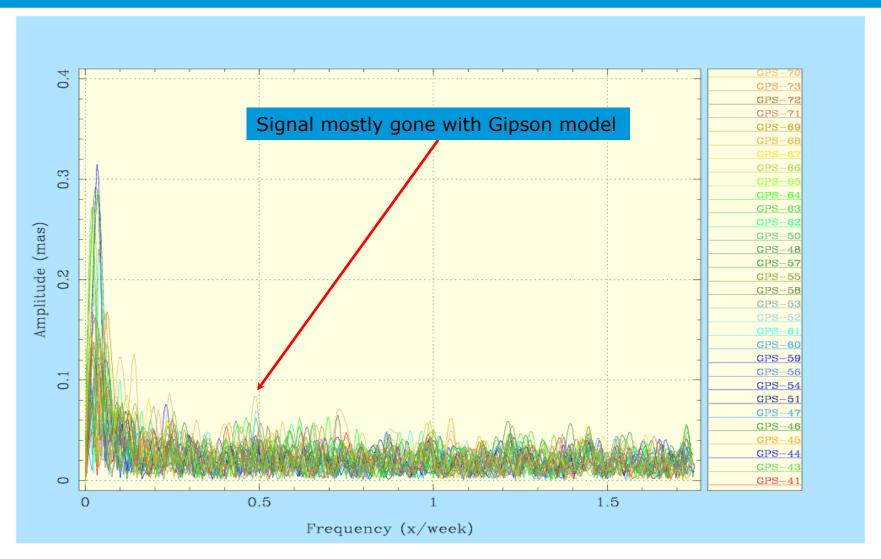
GPS Amplitude Spectrum IERS Model: Right Ascension of the Ascending Node





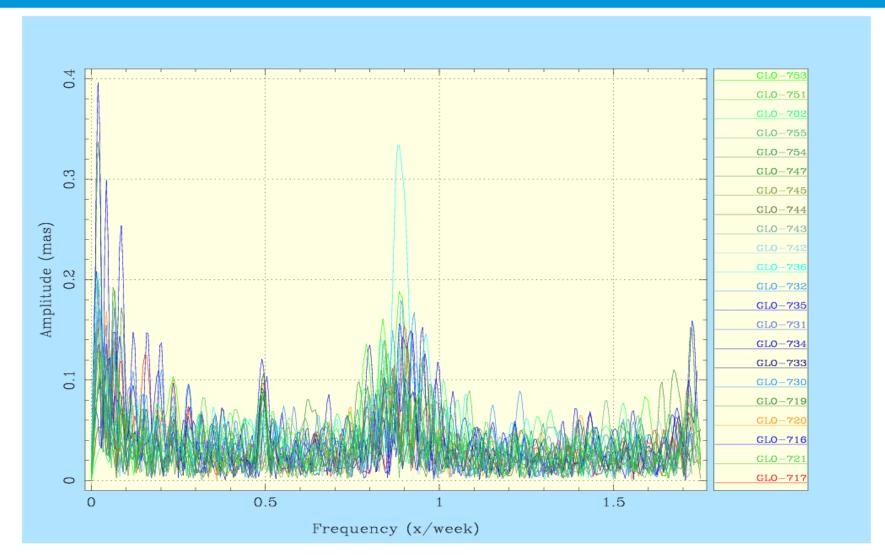
RAAN Amplitude Spectrum for GPS: Gipson model





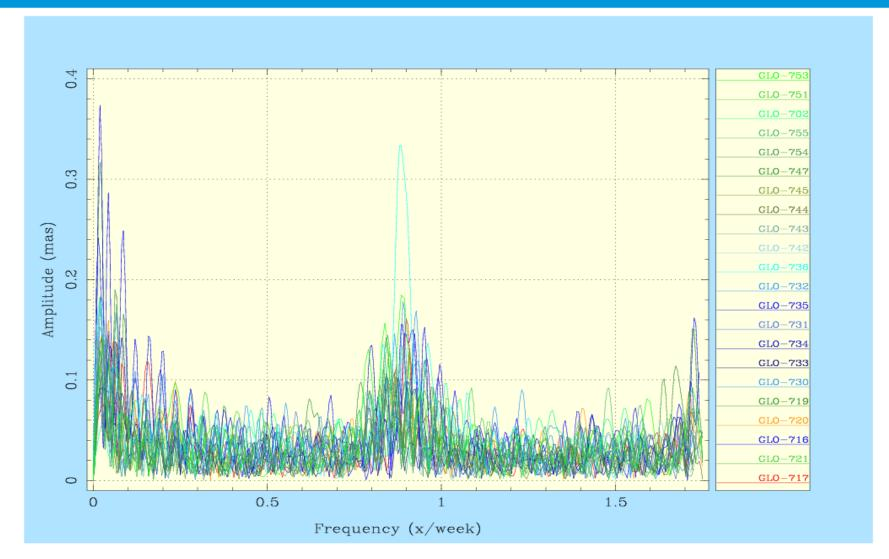
RAAN Amplitude Spectrum for GLONASS: IERS model





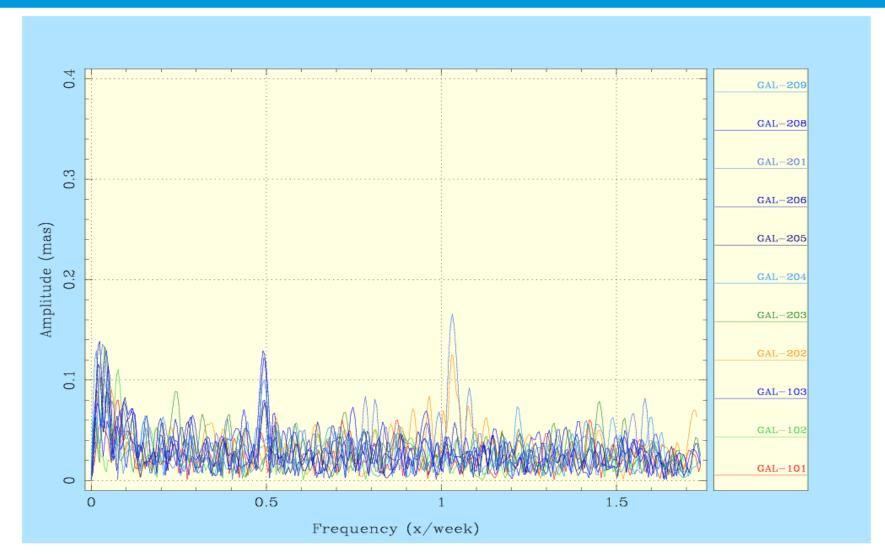
RAAN Amplitude Spectrum for GLONASS: Gipson model





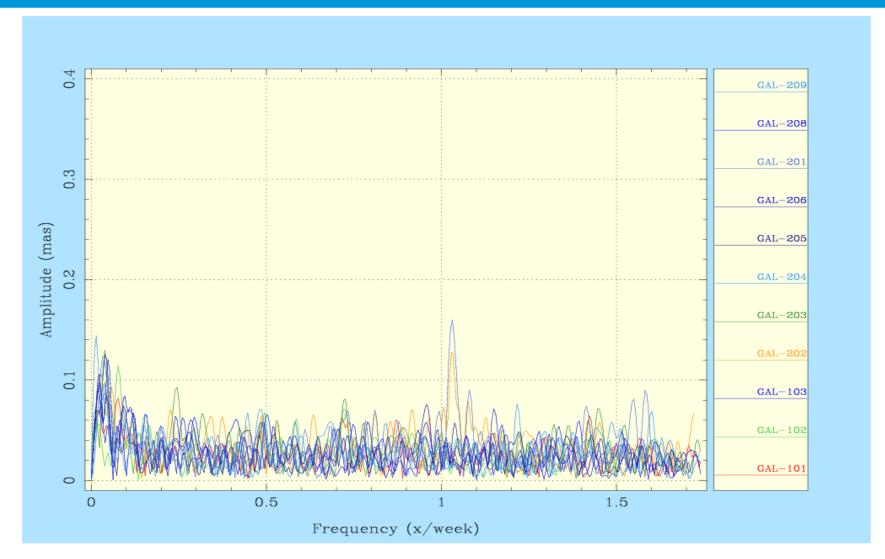
RAAN Amplitude Spectrum for Galileo: IERS model





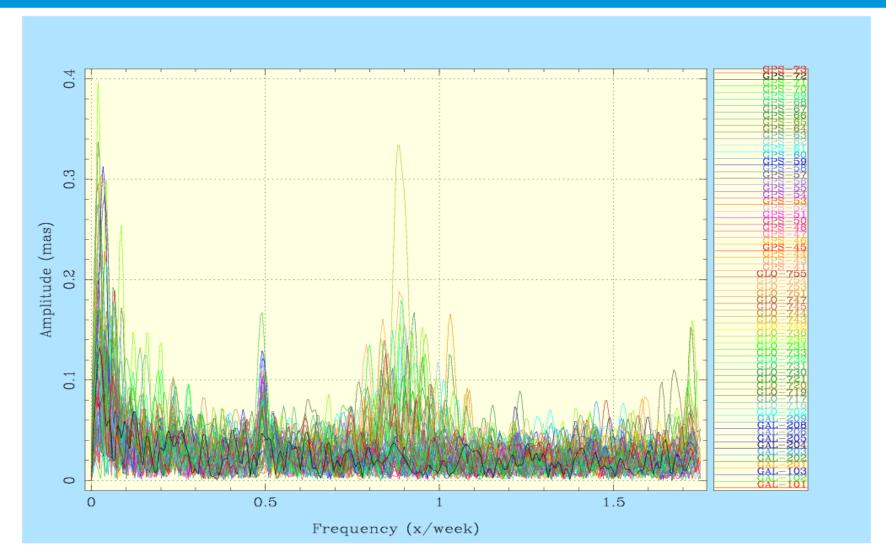
RAAN Amplitude Spectrum for Galileo: Gipson model





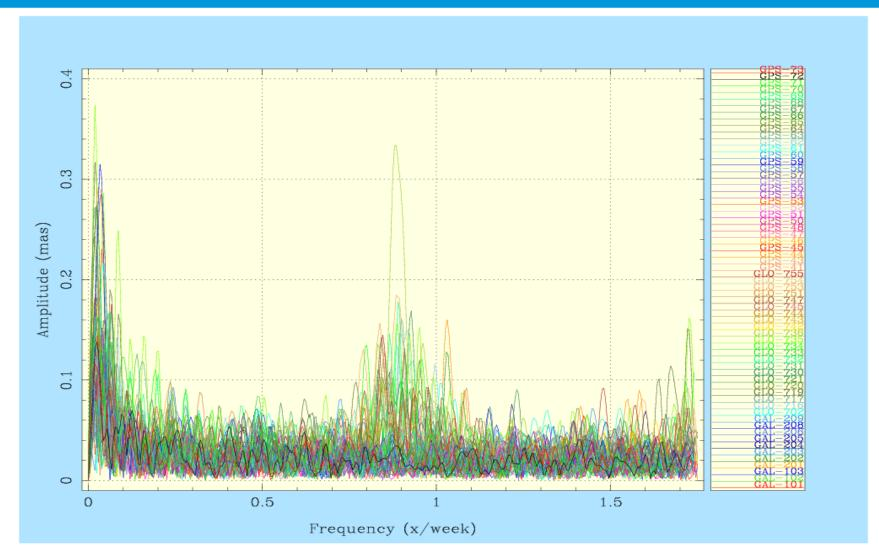
RAAN Amplitude Spectrum for ALL: IERS model





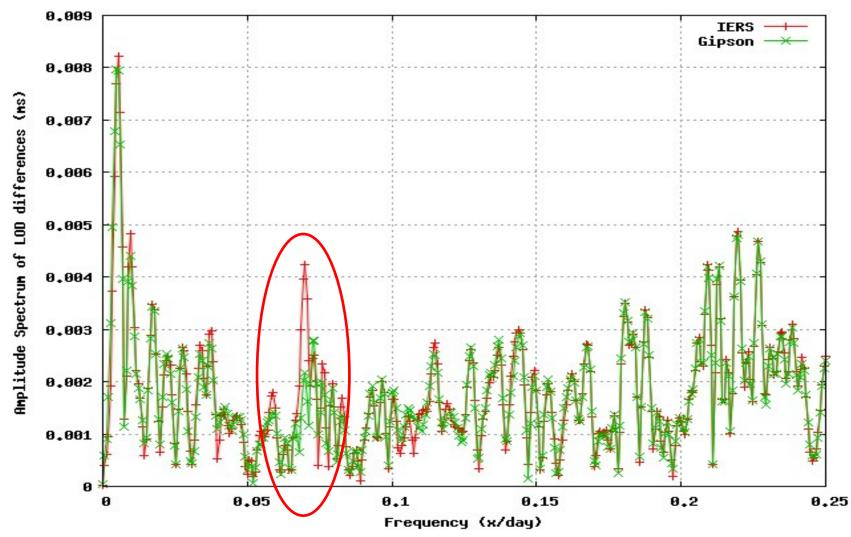
RAAN Amplitude Spectrum for ALL: Gipson model





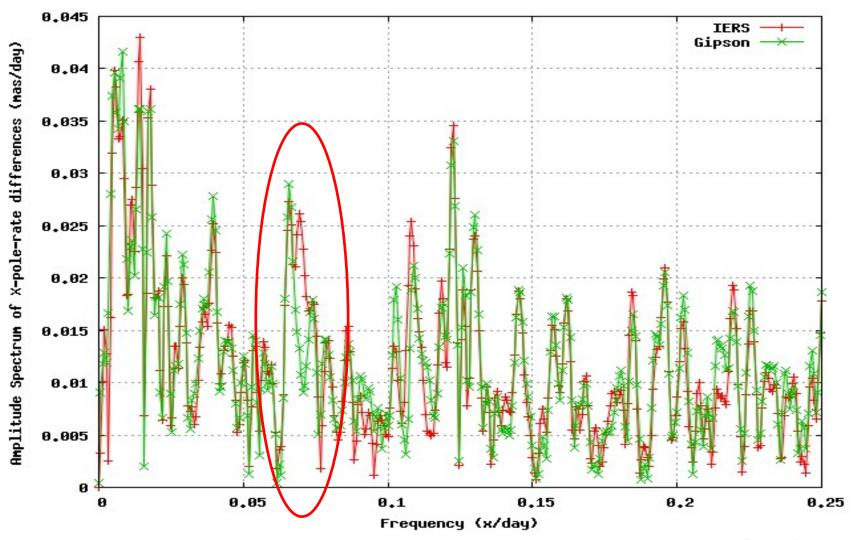
Amplitude Spectra: LOD





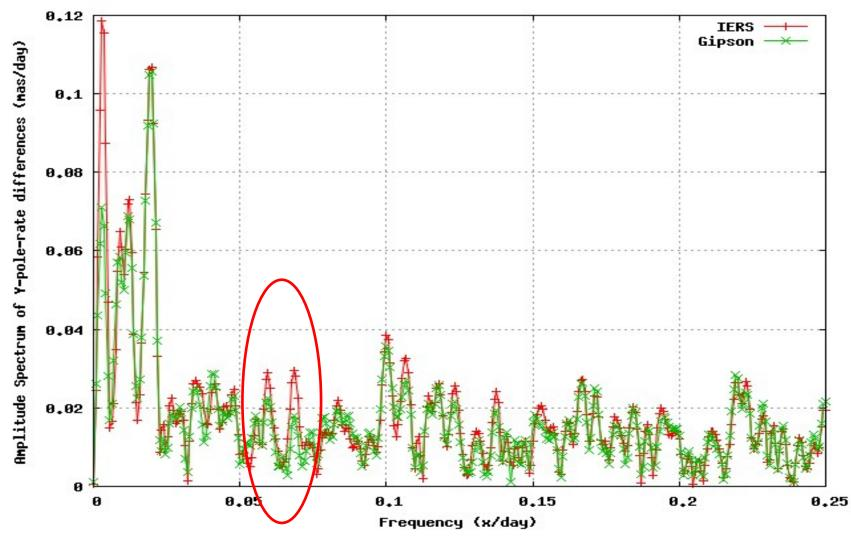
Amplitude Spectra: X-pole rate





Amplitude Spectra: Y-pole rate





Sub-daily ERP model conclusions



- The results confirm what we saw in 2011 with the 2010 Gipson model
- But in 2011 it was based only on using GPS, now we also included GLONASS and Galileo which gives more confidence in these results
- 14 day period most clearly seen in RAAN
 - Indicates largest model errors to be in UT/LOD?
 - 14 day period practically gone with the tested models
 - The models also reduce the 14-day peak in LOD
 - Gipson also reduces the 14-day peaks in X- and Y-pole rates
- Gipson model holds the promise to significantly reduce the 14-day periods observed in several of the IGS products
 - Model change has been proposed to the IERS conventions!
 - A ocean tides based model may be preferred but given the lack of such a VLBI based model is fully acceptable for the IGS

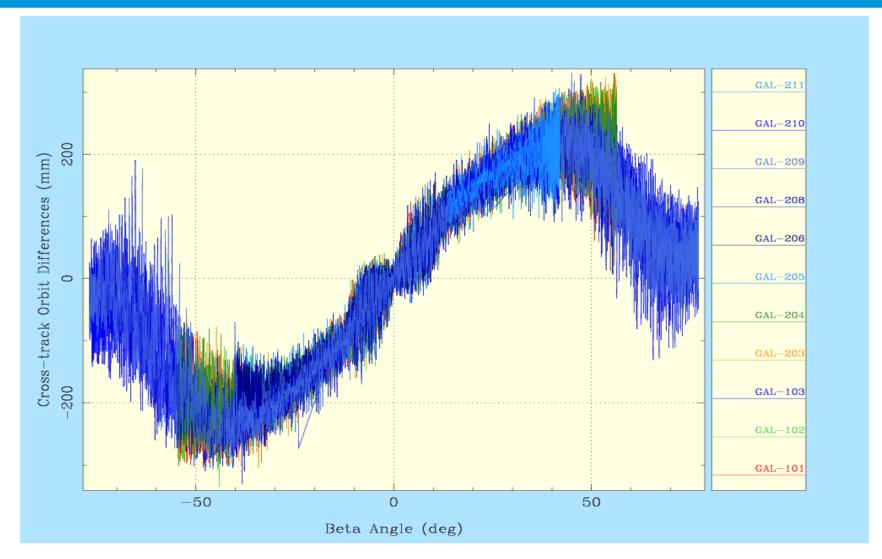
Towards Galileo in ESOC products Starting with IGS Final products



- Galileo well understood
 - Very good cooperation with Galileo Project!
 - Very good precision of Galileo Orbit
 - Ambiguity resolution no problem
- Metadata for IOV (GAL-1) available. FOC (GAL-2) will follow
 - Metadata needed from ALL GNSS would be very good
 - PCO/PCV values for the different frequencies
 - Satellite weight, sizes, and optical and IR material properties
- Radiation Pressure Model for Galileo very important
 - Very low weight
 - Different sizes of X- and Z-surface areas

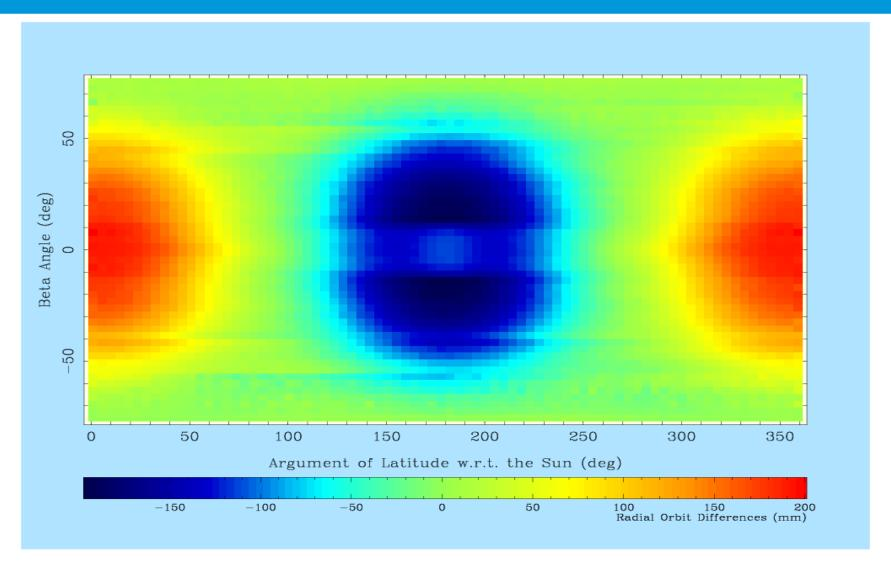
Galileo Radiation Pressure: Cross-track Effect





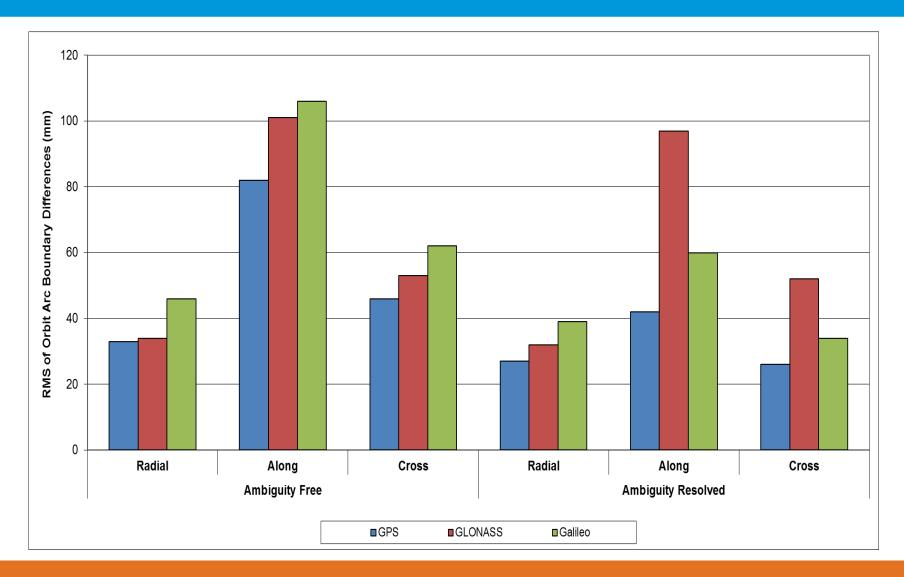
Galileo Radiation Pressure: Radial Effect





Performance of ESOC 3-GNSS Using full year of 2016





Conclusions



- Our knowledge about the satellites impacts the achievable accuracy
 - Minor changes in the box-wing models significantly affect the radial and cross-track of the orbit estimates
 - Also temperature household of the satellite, i.e. re-radiation, very important to model correctly
- Sub-daily ERP model investigations
 - A clearly better model was identified (Gipson)
 - Update of sub-daily ERP model proposed to IERS
- ESOC IGS Final products may be based on GPS + GLONASS + Galileo
 - Galileo orbit overlap amplitude spectrum very good!
 - Galileo metadata good example, all other GNSS should follow!
 - Galileo may enable IGS to contribute to terrestrial scale!?



THANK YOU

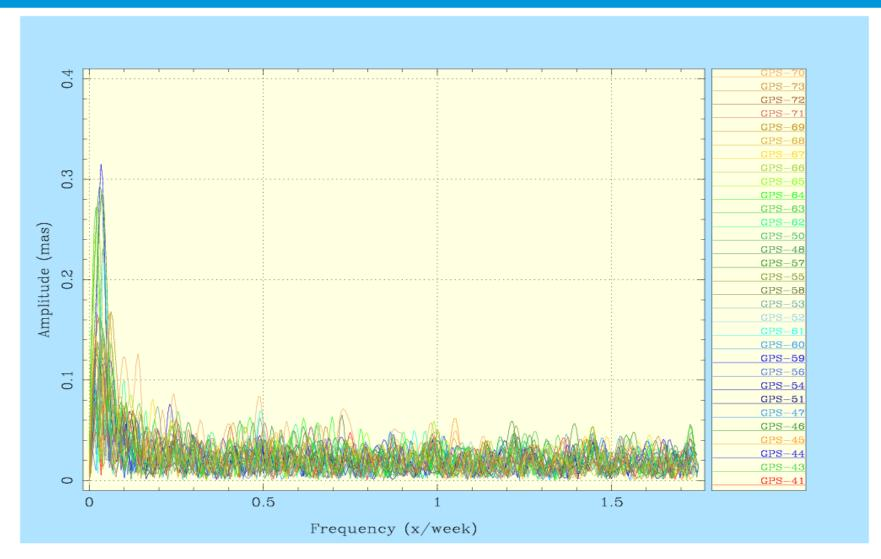
Tim Springer
Tim.Springer@esa.int
http://navigation-office.esa.int/

Florian Dilssner Florian. Dilssner @esa.int

ESA UNCLASSIFIED - For Official Use European Space Agency


RAAN Amplitude Spectrum for GPS: Gipson model





RAAN Amplitude Spectrum for Galileo: Gipson model





Multi-GNSS data processing 2014-2015



ESA and MGEX sites

